Space above this line reserved for Recorder of Deeds

TITLE OF DOCUMENT: First Restatement and Seventh Amendment to

Indenture of Trust and Restrictions for Turtle Creek,

City of O'Fallon St. Charles County, Missouri

DATE OF DOCUMENT: ______, 2013

GRANTOR(S): Turtle Creek Neighborhood Association, a Missouri

not for profit corporation

GRANTOR(S) MAILING ADDRESS: c/o Ronald French

1057 Pebble Beach Drive O'Fallon, Missouri 63366

GRANTEE(S): Turtle Creek Neighborhood Association, a Missouri

not for profit corporation

GRANTEE(S) MAILING ADDRESS: c/o Ronald French

1057 Pebble Beach Drive O'Fallon, Missouri 63366

RETURN DOCUMENTS TO: c/o Kristin A. Bourgeois

Sandberg Phoenix & von Gontard P.C. 600 Washington Ave., 15th Floor

St. Louis, Missouri 63101

LEGAL DESCRIPTION: See Exhibit A, attached hereto and incorporated

herein

BOOK AND PAGE OF SOURCE: Book 1722 Page 109 (Original Indenture), see also

next page for Amendments

Note: The terms "Grantor" and "Grantee" as used in this Cover Page are for recording and indexing purposes only. The instrument itself may refer to the parties by other designation.

FIRST RESTATEMENT AND SEVENTH AMENDMENT TO INDENTURE OF TRUST AND RESTRICTIONS FOR TURTLE CREEK, CITY OF O'FALLON ST. CHARLES COUNTY, MISSOURI

THIS FIRST RESTATEMENT AND SEVENTH AMENDMENT TO INDENTURE OF
TRUST AND RESTRICTIONS FOR TURTLE CREEK, CITY OF O'FALLON, ST. CHARLES
COUNTY, MISSOURI (the "Restatement") made and entered into this day of
, 2013, by the three (3) trustees of Turtle Creek Neighborhood Association,
hereinafter referred to as "Trustees".

WHEREAS, the original Indenture of Trust and Restrictions for Turtle Creek was recorded at Book 1722 Page 109 of the St. Charles County Records, as amended by First Amendment to Indenture of Trust and Restrictions for Turtle Creek recorded in Book 1737 Page 1536 of the St. Charles County Records, Third Amendment to Indenture of Trust and Restrictions for Turtle Creek recorded in Book 1878 Page 1130 of the St. Charles County Records, the Fourth Amendment to Indenture of Trust and Restrictions for Turtle Creek recorded in Book 2224 Page 1247 of the St. Charles County Records; the Sixth Amendment recorded in Book 4473 Page 830 of the St. Charles County Records, and the Second and Fifth Amendments never having been recorded (collectively the "Indenture");

WHEREAS, the plats showing the various Lots affected by the indenture and are incorporated herein are as shown on the following six Plats recorded in the Office of the Recorder of Deeds of St. Charles County, Missouri: Plat One which was recorded at Plat Book 32 Pages 170-175, Plat Two which was recorded at Plat Book 32 Pages 295-297, Plat Three which was recorded at Plat Book 33 Pages 243-247, Plat Four which was recorded at Plat Book 34 Pages 142-144, Plat Five which was recorded at Plat Book 35 Pages 140-143, and Plat Six which was recorded at Plat Book 36 Pages 28-32 (the "Plats").

WHEREAS, the Indenture affects and applies to all of that certain real estate located in St. Charles County, Missouri, and legally described as set forth in Exhibit A attached hereto (the "Property").

WHEREAS, according to Article XI, Paragraph 5 of the Indenture, any or all the terms and provisions of this Indenture may be altered, amended or revoked by a written agreement signed not less than two-thirds (2/3) of all record owners of the Lots of Turtle Creek.

WHEREAS, the owners of two-thirds (2/3) of the Lots in Turtle Creek Plats 1-6 have voted in writing to restate the indenture to create a single governing document and also to amend the Indenture as set forth herein.

WHEREAS, it is the purpose and intention of this Indenture to preserve the Property as a restricted neighborhood and to protect the same against certain uses by the adoption of this Indenture, and to apply the plan contained in this Indenture to all of said land described herein, including all common land, and mutually to benefit, guard and restrict future residents of the Subdivision and to foster their health and safety; and

WHEREAS, all reservations, limitations, conditions, easements and covenants herein contained, and all of which are sometimes hereafter termed "restrictions," are jointly and severally for the benefit of all persons who may purchase, hold or reside upon the tract covered by this instrument.

NOW THEREFORE, the undersigned Trustees, on behalf of the owners of two-thirds (2/3) of the Lots as described in Turtle Creek Plats, hereby amend and restate the Indenture as follows:

ARTICLE I DEFINITION OF TERMS

The following terms when used in this Indenture (unless the context requires otherwise) shall have the following meanings:

- 1. "Architectural Control Committee" shall have the meaning set forth in Article VI hereof.
- 2. "Common Ground" or "Common Land" or "Common Property" (or the plural of any thereof) shall mean and refer to all real property and the improvements thereon owned by the Trustees and all easements (including, but not limited to, the "Fence Easement"), licenses and other rights held by the Trustees for the common use and enjoyment of all Owners, including, without limitation, parks, open spaces, cul-de-sac islands, recreational facilities, lakes, streets, paths, trails, walkways, storm water (including retention basins) and sanitary sewers and drainage facilities, retaining walls, subdivision entrance ways and monuments, street lights, and other such areas and facilities as may be shown on the record plat(s) of the Subdivision. Nothing hereinabove contained shall be deemed a representation that any of the enumerated facilities are or will be included in the Subdivision or that any such facilities will be constructed upon Common Ground.
- 3. "Consumer Price Index" shall mean and refer to the Consumer Price Index For All Urban Consumers, All Items, St. Louis, Missouri (1982 84 = 100) published by the Bureau of Labor Statistics, United States Department of Labor.
- 4. "First Party" shall mean and refer to Glen Eagle Associates, L.L.C., a Missouri limited liability company, its successors and assigns, including, but not limited to, any builder or developer who purchases vacant Lots or parcels of land constituting a portion of the Property for the purpose of building residences thereon for sale to third persons.
- 5. "Golf Course" shall mean and refer to the golf course constructed upon the Golf Course Property.
- 6. "Golf Course Property" shall mean and refer to the real property described on Exhibit B attached hereto and incorporated herein by reference.

- 7. "Indenture" shall mean and refer to this Indenture of Trust and Restrictions for Turtle Creek, City of O'Fallon, St. Charles County, Missouri, as from time to time amended or restated
- 8. "Lot" shall mean and refer with the exception of Common Ground, subdivision plat of the Property. To any plot of land, shown on the recorded
- 9. "Owner" shall mean and refer to the record owner, whether one or more persons or entities, of the fee simple title to any Lot, including contract sellers but excluding those having such interests as security for the performance of an obligation and excluding First Party.
- 10. "Property" shall mean and refer to the real property described on Exhibit A attached hereto and incorporated herein by reference, and, if and to the extent added to the Subdivision pursuant to Article XI, Section 4 of this Indenture, shall include any Additional Property added by First Party.
- 11. "Subdivision" shall mean and refer to Turtle Creek, the subdivision of the Property created by recording the aforesaid plats in the St. Charles County Records.
- 12. "Trustees" shall mean and refer to those persons designated in the preamble to this Indenture, and their successors and assigns as appointed or elected in accordance with the provisions of Article IV hereof.

ARTICLE II DURATION OF TRUST

The Indenture of Trust herein created shall continue until such time as the plat(s) of the Property constituting the Subdivision may be vacated by the City of O'Fallon, Missouri, or its successors, after which period of time fee simple title to the Common Property shall vest in the then record Owners of all Lots constituting a part of the Property, as tenants in common. The rights of said tenants in common shall only be appurtenant to and in conjunction with their ownership of Lots in said plat(s), and any conveyance or change of ownership of any Lot shall carry with it ownership in Common Property so that none of the Owners of Lots and none of the owners of the Common Property shall have such rights of ownership as to permit them to convey their interest in the Common Property except as is incident to the ownership of a Lot, and any sale of any Lot shall carry with it without specifically mentioning it all the incidents of ownership of the Common Property; provided, however, that all of the rights, powers and authority conferred upon the Trustees shall continue to be possessed by said Trustees.

ARTICLE III RESERVATION OF EXPENDITURES

First Party reserves the right to receive and retain any money consideration which may be refunded or allowed on account of any sums previously expended or subsequently provided for sewers, gas pipes, water pipes, conduits, poles, wires, street lights, roads, streets, recording fees, subdivision fees, consultation fees, or fees, charges and expenses incurred with respect to the Property.

ARTICLE IV DESIGNATION AND SELECTION OF TRUSTEES AND MEETINGS OF LOT OWNERS

- 1. <u>Original Trustees</u>. The original Trustees shall be Lawrence G. Schmidt, Michael E. White-Aker and Robert G. McKelvey, who, by their signatures hereto, consent to serve in such capacity until their successors are elected or appointed as hereinafter provided. Should an original Trustee or a successor Trustee appointed by First Party resign other than as required by Section 2 of this Article IV, refuse to act, become disabled or die, First Party shall have the power to appoint, by duly written, recorded instrument, a successor Trustee who shall serve until his successor is elected by the Owners in the manner hereinafter provided.
- Election of Trustees. At such time as the City of O'Fallon, Missouri (the "City") has issued occupancy permits ("Permits") for residences on 267 Lots (50% of the Lots to be developed in the Subdivision), First Party shall cause the resignation of one (1) of the original Trustees, and a successor Trustee shall be elected by the then Lot Owners. At such time as the City has issued Permits for residences constructed on 507 Lots (95% of the Lots to be developed in the Subdivision), First Party shall cause the resignation of a second original Trustee, and a successor Trustee shall be elected by the then Lot Owners. The two (2) Trustees elected by the Lot Owners pursuant to the foregoing provisions shall serve until such time as all Lots in the Property have been sold and conveyed for residential use, when the term of such elected Trustees shall expire and First Party shall cause the resignation of the third original Trustee then serving hereunder, and the then Owners shall elect three (3) successor Trustees, one (1) of which shall be elected to serve for one (1) year, one (1) of which shall be elected to serve for two (2) years, and one of which shall be elected to serve for three (3) years from the date of election. Thereafter, all Trustees shall be elected for terms of three (3) years each.
- 3. Manners of Conducting Elections; Meetings of Owners. (a) The elections for the first two (2) successor Trustees under Article IV, Section 2 of this Indenture shall be by mail. Notice of call for nominations shall be sent to all Owners, and shall require all nominations be received within thirty (30) days thereafter. Upon receipt, all nominations will be compiled on an election ballot and mailed to all Owners, who shall have thirty (30) days thereafter to cast their votes and return their ballots to First Party. The person receiving the most votes shall be elected the successor Trustee; provided, however, if the person elected declines to serve, the person receiving the next highest number of votes shall be declared the Trustee unless he/she also declines to serve, in which event the position shall be given to the next highest vote recipient and the process shall continue until the position is accepted. In the event of a tie a runoff election

shall be conducted by mail in the aforesaid manner. For purposes hereof, nominations and/or ballots shall be timely received if postmarked by the United States Postal Authority no later than midnight on such thirtieth (30th) day.

- (b) Except as provided in Article IV, Section 3(a) of this Indenture, all elections by Owners shall be preceded by notice signed by the Trustees then in office, or should there be no Trustees, then by three (3) such Owners, sent by mail to or personally served upon all Owners at least ten (10) days before the date fixed for the meeting to be held for the purpose of electing Trustees. The said notice shall specify the time and place of meeting which shall be in St. Charles County. At such meeting or at any adjournment thereof the majority of the Owners attending such meeting in person or by proxy, shall have the power to elect such Trustees, who shall thereupon serve until their successors have been duly appointed or elected and qualified. At such meeting, each Owner (whether attending in person or by proxy) shall be entitled to one (1) vote, which, when the Owner constitutes more than one person or entitled shall be cast as they among them shall determine; in no event shall more than one (1) vote be cast with respect to any Lot. The result of any election of Trustees shall be certified by the persons elected as chairman and secretary at such meeting and their certification shall be acknowledged and recorded. Any business relevant or pertinent to the affairs of the Subdivision may be transacted at any meeting of Owners called in conformity with the procedure described above. Twenty-five percent (25%) of the Owners shall constitute a quorum for the purpose of electing Trustees and for the purpose of conducting any other business coming before a meeting.
- 4. Qualification of Trustees. Any Trustee elected under the provisions of this Article shall be an Owner in the Subdivision or an officer or agent of a corporate Owner, and if such Owner sells his or her Lot or resigns, refuses to act, becomes disabled, or dies, the remaining Trustees shall appoint an Owner to act as the successor for the unexpired portion of the term of the Trustee no longer acting. Where the provisions of this instrument cannot be fulfilled by reason of unfilled vacancies among the Trustees, the Board of Alderman of the City of O'Fallon, Missouri, or its successors may, upon the petition of any concerned resident or Owner in the Subdivision, appoint one or more Trustees to fill the vacancies until such time as Trustees are elected or selected in accordance with this Indenture. Any person so appointed who is not an Owner within the Subdivision shall be allowed a reasonable fee for his services by the order of appointment, which fee shall be levied as a special assessment against the Lots and which fee shall not be subject to any limitations on special assessments contained in this Indenture or elsewhere.

ARTICLE V TRUSTEES' DUTIES AND POWERS

The Trustees shall have the rights, powers authorities described throughout this Indenture and following rights, powers and authorities:

1. <u>Acquisition of Common Property</u>. To acquire and hold the Common Property in accordance with and pursuant to the Ordinance and in accordance with and subject to the provisions of this Indenture, and to deal with any such Common property as hereinafter set forth.

- 2. Control of Common Property. To exercise such control over the easements, streets and roads, sidewalks (except for those easements, streets and roads and sidewalks which are now or may hereafter be dedicated to public bodies or agencies), entrances and entrance markers, lights, gates, park areas, lakes, cul-de-sac islands, medians, shrubbery, storm water sewers, sanitary sewer trunks and lateral lines, pipes and disposal and treatment facilities constituting Common Property as may be shown on the record plat(s) of the Subdivision, as is necessary to maintain, repair, rebuild, supervise and insure the proper use of said easements, streets and roads, etc., by the necessary public utilities and others, including the right (to themselves and others to whom they may grant permission) to construct, operate and maintain on, under and over said easements and streets, sidewalks, sewers, pipes, poles, wires and other facilities and public utilities for services to the Lots, and the right to establish traffic rules and regulations for the usage of driveways, streets and parking lots in the Subdivision.
- 3. <u>Maintenance of Common Property</u>. To exercise control over the Common Property and easements for the exclusive use and benefit of residents of the Subdivision, and to pay real estate taxes and assessments on said Common Property out of the general assessment hereinafter authorized; to maintain and improve the Common Property with shrubbery, vegetation, decorations, buildings, recreational facilities of any kind or description, other structures, and any and all other types of facilities in the interest of health, welfare, safety, morals, recreation, entertainment, education, and general use of the Owners and residents in the Subdivision, all in conformity with applicable laws; and to prescribe by reasonable rules and regulations the terms and conditions of the use of Common Property, all for the benefit and use of the Owners and residents in the Subdivision and according to the discretion of the Trustees. Notwithstanding anything contained in this Section or elsewhere in this Indenture to the contrary, the Trustees shall have authority to lease, on terms acceptable to the Trustees in their sole discretion, all or any portion of the Common Ground described on <u>Exhibit D</u> attached to and incorporated by reference, to MNGL for use as a parking lot for the Golf Course.
- 4. <u>Maintenance of Fence Easements</u>. There are or may hereafter be created and established on the record plat(s) of the Subdivision or by separate recorded instruments fence maintenance easements (the "Fence Easements") for the purpose of enabling the Trustees to maintain the barrier fence to be installed in the rear of the Lots backing to the Golf Course Property. Without limiting the generality of Article V, Section 3 of this Indenture, the Trustees shall have the power, authority and responsibility to maintain, improve and repair the fencing installed within the Fence Easements as part of the Common Property, and shall include the cost thereof in the annual assessment levied pursuant to Article VIII, Section 3 of this Indenture, provided, however, in the event the Trustees shall fail to maintain such fencing, the owner and/or operator of the Golf Course shall have the right and option to enter upon the Lots burdened by the Fence Easement to maintain the same. The Trustees and the owner/operator of the Golf Course are hereby granted easements in gross upon, over and across the Property for ingress to and egress from the Fence Easements.
- 5. <u>Dedication</u>. To dedicate to public use any private streets constructed or to be constructed in the Property whenever such dedication would be accepted by a public agency.

- 6. <u>Easements</u>. To grant easements for public streets, sewers, utilities and cable television on and over the Common Property. Notwithstanding anything contained in this Indenture to the contrary, if required in connection with First Party's or its successors' or assigns' development of property adjacent to the Property including, but not limited to, the Additional Property (as defined in Article XI, Section 4 hereof), or in connection with the development or operation of the Golf Course, the Trustees shall grant such easements to enter the Common Ground as may be required to from time to time, erect, install, maintain, repair, rebuild and operate water, sewer, gas, telephone, power and cable television pipes, lines, poles and conduits including the right to clear the right-of-way for such pipes, lines, poles and conduits, and to keep it clear of brush and trees. The provisions of this Article V, Section 6, shall not be amended, modified or deleted without the prior written consent of First Party.
- 7. <u>Enforcement.</u> To prevent, as Trustees of an express trust, any infringement and to compel the performance of any restriction set out in this Indenture or established by law, and also any rules and regulations issued by said Trustees governing the use of the Common Property or any matters relating thereto. This provision is intended to be cumulative and not to restrict the right of any Owner to proceed in his own behalf, but the power and authority herein granted to the Trustees is intended to be discretionary and not mandatory.
- 8. <u>Vacant and Neglected Lots</u>. To clean up rubbish and debris, to remove grass and weeds from and to trim, cut back, remove, replace and maintain trees, shrubbery and flowers, and to maintain the exterior appearance of any structures upon any vacant or neglected Lots or parcels of land in the Property, and the Owners thereof may be charged with the reasonable expenses so incurred. The Trustees, their agents or employees, shall not be deemed guilty or liable for any manners of trespass or any other act or any injury, abatement, removal or planting. In the event this Article V Section 8 of the Indenture is violated, and in addition to the aforementioned right of the Trustees to cure the violation, the Trustees are also authorized, in their sole discretion, to fine any offending Lot Owner up to \$250.00 per day that the violation continues.
- 9. <u>Plans and Specifications</u>. As more specifically provided in Article VI hereof, to consider, approve or reject any and all plans and specifications for any and all buildings or structures and any additions or exterior renovations thereto, fences, satellite dishes, swimming pools, tennis courts, playground equipment and landscaping proposed for construction, erection or installation on any Lot. In acting hereunder, the Trustees shall consider and apply the limitations and parameters established in this Indenture and shall otherwise use their discretion in determining what is best for the Subdivision as a whole, and in no event shall a decision to allow or disallow any item constitute precedent for any similar future request, nor shall such a decision be considered a reversal of any past request for similar approval.
- 10. <u>Deposits</u>. To require a reasonable deposit in connection with the proposed erection of any building or structure, fence, detached building, outbuilding, swimming pool, tennis courts, or other structure in the Property approved in accordance with Section 8 of this Article V and Article VI of this Indenture, in order to provide that upon completion of the project, all debris shall be removed from the site and from adjacent Lots and parcels, and that any and all damages to subdivision improvements shall be repaired.

- 11. <u>Insurance</u>. To purchase and maintain in force such insurance as they may deem appropriate, including, but not limited to, property insurance and liability insurance protecting the Trustees and the Owners from any and all claims for personal injuries and property damage arising from use of the Common Property and facilities.
- 12. <u>Employment</u>. In exercising the rights, powers and privileges granted to them and in discharging the duties imposed upon them by the provisions of this Indenture, from time to time to enter into contracts, employ agents, servants and labor as they may deem necessary or advisable, and to defend suits brought against them individually or collectively in their capacity as Trustees.
- 13. <u>Condemnation</u>. In the event it shall become necessary for any public agency to acquire all or any part of the Common Property for a public purpose, the Trustees are hereby authorized to negotiate with such public agency for such acquisition and to execute instruments necessary to that purpose. Should acquisition by eminent domain become necessary, only the Trustees need be made parties, and any proceeds received shall be held by the Trustees for the benefit of those entitled to the use of said Common Property.
- 14. <u>Variances</u>. To grant variances from the provisions of this Indenture where, in the sole discretion of the Trustees, due cause therefor is demonstrated by an Owner.

ARTICLE VI ARCHITECTURAL AND ENVIRONMENTAL CONTROL

Architectural Approval. From and after such time as a Lot becomes subject to assessment as provided in Article VIII of this Indenture, no building, fence, wall, driveway or other structure, swimming pool, tennis courts or improvement shall be commenced, erected or maintained on such Lot, nor shall any exterior addition to, removal of all or any part thereof, or exterior change or alteration (structural or nonstructural) in any improvement on such Lot be made, nor shall any tree with a three inch (3") or greater caliper be removed, nor shall the grade or slope of any Lot be changed, nor shall any item, apparatus or device be attached to or the color or other exterior appearance of any structure upon any such Lot be changed until the plans and specifications showing the degree, nature, kind, shape, size, square footage, height, elevation, materials, colors, location and configuration of the same shall have been submitted to and approved in writing by the Trustees, or, if so appointed by the Trustees in their sole discretion, by an architectural committee composed of three (3) or more representatives. Reference herein to "Architectural Control Committee," shall refer either to the aforesaid committee, if appointed and constituted, or to the Trustees, whichever happens to be acting at the time. In the event the Architectural Control Committee fails to approve or disapprove any design, materials, colors or location within forty-five (45) days after all required plans and specifications have been submitted to it (and fees, if required, have been paid), approval will not be required and this provision will be deemed to have been fully complied with. The Architectural Control Committee is authorized where it deems appropriate to charge a review fee for any submission to defray the costs of reviews it conducts or authorizes.

- 2. <u>Architectural Restrictions</u>. Without limiting any other provision of this Indenture or diminishing the authority of the Architectural Control Committee under Article VI, Section 1 of this Indenture, the following restrictions shall apply to all Lots within the Subdivision:
- (a) No hedge or mass planting shall be erected, placed or altered on any Lot nearer to any street than the minimum building set-back line without the approval of the Architectural Control Committee and appropriate governmental authorities.
- (b) No fence may be erected on any Lot that without the approval of the Architectural Control Committee and the appropriate governmental authorities. All fences which have been erected prior to the date of this Restatement are deemed approved. See Article IX Section 18 for additional restrictions related to fencing.
- (c) No Lot Owner shall change the appearance of any improvements within or upon the Common Ground.
- (d) No addition, alteration or improvement to the Lots or Common Ground shall, without the prior approval of the Trustees, cause any increase in the premiums of any insurance policies carried by the Trustees or by the Owners of any Lots other than those affected by such change.
- (e) No separate detached buildings, storage sheds, barns or other structures are to be placed on any Lot within the Subdivision.
- (f) Room, garage or other additions to the improvements on any Lot must be of similar materials and siding color as the main structure, and all specifications of material, plans and colors must first receive approval from the Architectural Control Committee.
- 3. <u>Exemption</u>. Notwithstanding anything contained in this Article VI or elsewhere in this Indenture to the contrary. So long as the Jones Parcel is encumbered by a Subindenture providing for architectural review and approval of improvements placed thereon by other than Jones or its successors or assigns, the Jones Parcel shall be and hereby is exempted from compliance with the terms and provisions of this, Article VI of the Indenture, and, as it relates to the Jones Parcel, any reference in the Indenture to the "Architectural Control Committee" shall mean and refer to the committee established under such name in the Sub indenture.

ARTICLE VII SEWERS AND DRAINAGE FACILITIES

- 1. <u>Trustees' Responsibility Common Property</u>. The Trustees shall be responsible for the maintenance, repair and replacement of the private sanitary and storm sewers, if any, any retention basins, and any other sanitary or storm sewers or other drainage facilities located on and servicing any Common Property or improvements thereon in the Subdivision.
- 2. <u>Owners' Responsibility</u>. Each Owner shall be responsible for the maintenance, repair and replacement of the lateral sewage line or lines servicing such Owner's Lot.

3. <u>Sump Pump Drainage</u>. Perpetual easements ten feet (10') in width along the rear lot lines and three feet (3') in width along the side lot lines of all Lots in the Subdivision are hereby established for sump pump drainage purposes. Without limiting the generality of the provisions of Article V, Section 2 or any other provision of this Indenture, the Trustees shall be responsible for the maintenance, cleaning out and repair of all such sump pump drainage easements, and are hereby granted easements in gross for ingress to and egress from such sump pump drainage easements and as otherwise required to perform their duties and responsibilities under this Indenture.

ARTICLE VIII ASSESSMENTS

- 1. <u>General</u>. First Party, for each Lot within the Property, hereby covenants, and each Owner of any Lot by acceptance of a deed therefor, whether or not it shall be so expressed in any such deed or other conveyance, shall be deemed to covenant and agree to pay (i) annual assessments or charges; and (ii) special assessments, such assessments to be fixed, established and collected from time to time as hereinafter provided. The annual and special assessments together with such interest thereon and costs of collection thereof shall be a charge on the Lot and shall be a continuing lien upon the property against which such assessment is made. Each such assessment, together with interest thereon and cost of collection thereof, shall also be the personal obligation of the person who was the Owner of such property at the time when the assessment fell due.
- 2. <u>Purpose</u>. The assessments levied under this Article shall be used exclusively for the purpose of promoting the recreation, health, safety and welfare of the residents in the Subdivision and in particular for the rendering of services in the furtherance of such purposes, including the carrying out of all functions herein authorized, and for the acquisition, improvement, maintenance and operation of the Common Property and all facilities thereon and easements herein or on the plat(s) of the Subdivision established, including, but not limited to, the payment of taxes and insurance thereon, and repair, maintenance, replacements and additions thereto, and for the cost of labor, equipment, materials, management and supervision thereof, and for such other needs as may arise.
- Annual Assessments. The maximum annual assessment shall, until increased as herein authorized, be Five Hundred and 00/100 Dollars (\$500.00) per Lot; provided, however, that the Trustees may increase such assessment for any assessment year by an amount which is equal to the increase in the Consumer Price Index as indicated by the last available Index published prior to the assessment year over the corresponding last available Index published prior to commencement of the first assessment year hereunder. If such Index be discontinued, the Trustees shall utilize a successor index, determined by the Trustees in their sole judgment, to be most similar to the discontinued Index. The Trustees may, after consideration of current maintenance costs and future costs and needs, fix the actual assessment for any year at a lesser amount. The Trustees may change the basis and maximum of assessments provided for herein upon the approval of a majority of the Trustees and the assent of a majority of the Owners voting in person or by proxy at a meeting duly called for such purpose, written notice of which shall

have been sent to all Owners at least thirty (30) days in advance and shall set forth the purpose of the meetings. Each annual assessment shall be levied prior to or during the year for which it is levied, notice thereof being given by first class mail addressed to the last known or usual post office address of each Owner and deposited in the United States mail with postage prepaid, or by posting of a notice of the assessment upon the Lot against which it applies. Each annual assessment shall be due on the date which is thirty (30) days after such mailing or posting, and shall become delinquent if not paid within thirty (30) days following such due date.

- 4. <u>Storm Water Facilities</u>. In addition to the foregoing, the Trustees are authorized to make separate annual assessments upon and against each Lot for the purpose of maintaining or repairing storm water storage, disposal or sewer facilities located within the Subdivision; PROVIDED, HOWEVER, the separate power granted to the Trustees by this Section 4 shall expire with the calendar year following the acceptance of any such storm water facilities for maintenance by an appropriate governmental body or public utility. Any assessment made under authority granted in this, Section 4, shall be assessed and collected in the same manner as the assessments under Section 3 above, and the Trustees shall have the same powers of collection and lien rights against the Lots as provided in said Section 3.
- Special Assessments. If at any time the Trustees consider it necessary to make any expenditure requiring an assessment additional to the annual assessment, they shall submit a written outline of the contemplated project and the amount of the assessment required to the then Lot Owners. If such assessment is approved, either at a meeting of the Owners called by the Trustees, by a majority of the votes cast in person and by proxy, or on written consent of a majority of the total votes entitled to vote thereon, the Trustees shall notify all Owners of the additional assessment; PROVIDED, HOWEVER, that in determining such required majority, each Owner shall be entitled to one (1) full vote, except that only those who have paid all assessments theretofore made shall be entitled to vote. The limit of the annual assessments for general purposes set forth in Section 3 hereof shall not apply to any assessment made under the provisions of this Section 5. Notice of any special assessment hereunder shall be given in the same manner as notices of annual assessments are given, with such assessment becoming delinquent thirty (30) days after the date of such notice.
- 6. <u>Prorations</u>. Should a Lot become subject to assessments after January 1 in any year, and should an annual or special assessment have been levied for that year, then such assessment shall be adjusted so that such Lot shall be charged with a portion of the assessment prorated for the balance of that year.
- 7. <u>Interest and Liens</u>. All assessments shall bear interest at the rate of one percent (1%) over the from time-to-time publicly announced floating prime rate of interest charged by The Boatmen's National Bank of St. Louis, St. Louis, Missouri, from the date of delinquency, and such assessment, together with interest and costs of collection, shall constitute a lien upon the Lot against which it is assessed until the amount, together with interest and charges, is fully paid. As an assessment becomes delinquent, the Trustees may execute and acknowledge an instrument reciting the levy of the assessment and cause the same to be recorded in the Recorder of Deeds Office for St. Charles County, Missouri, and thereafter institute any appropriate legal action to enforce such lien. Should an Owner pay an assessment after the recording of a notice

thereof, as herein provided, the Trustees shall cause to be executed and recorded (at the expense of the Owner of the affected Lot) a release of said lien. The lien of the assessments provided for herein shall be subordinate to the lien of any institutional (bank, savings and loan association, pension or retirement fund, insurance company or federally insured mortgage) first mortgage now or hereafter placed upon any Lot with respect to which assessments have become due and payable prior to a sale or transfer of such Lot pursuant to foreclosure or transfer in lieu of foreclosure. Such sale or transfer shall not relieve such Lot from liability for any assessments thereafter becoming due, nor from the lien of any such subsequent assessment. As used herein, the term "mortgage" or "mortgages" shall include deed or deeds of trust.

- 8. <u>Exemptions</u>. The following properties subject to this Indenture shall be exempt from the assessments, charges and liens created herein: (i) All Common Property; (ii) All properties exempted from taxation under the laws of the State of Missouri; and (iii) All Lots owned by First Party until occupied or until title to the Lot has been transferred to the first purchaser thereof at retail (as distinguished from sales in bulk or at wholesale to others for development or resale). No Lot devoted to residential use shall be exempt from assessment hereunder
- 9. <u>Keeping of Funds</u>. The Trustees shall deposit the funds coming into their hands as Trustees in a bank protected by the Federal Deposit Insurance corporation or in a savings and loan association protected by the Federal savings and Loan Insurance Corporation, the treasurer being bonded for the proper performance of his duties in an amount fixed by the Trustees.
- 10. <u>Ordinance Compliance</u>. Notwithstanding any other conditions herein, the Trustees shall make suitable provisions for compliance with all subdivision and other ordinances, rules and regulations of the City of O'Fallon, Missouri, including, but not limited to, street lights, and for such purposes shall not be limited to the maximum assessment provided for herein.

ARTICLE IX RESTRICTIONS

In addition to the limitations and restrictions imposed by other provisions of this Indenture and the Ordinance, the following restrictions are imposed upon and against the Property and each Lot now or hereafter existing therein:

- 1. <u>Building Use</u>. No building or structure shall, without the approval of the Trustees, be used for a purpose other than that for which the building or structure was originally designed.
- 2. <u>Building Size and Location</u>. No building shall be constructed within the Subdivision smaller in size than the following:

and all residences shall have a minimum of a two (2) car garage.

No building or structure shall be located on any Lot nearer to the street(s) upon which such Lot fronts or by which such Lot is bordered or the side or rear Lot lines than the front building line or side or rear set-back lines shown on the plats of the Subdivision.

- 3. <u>Resubdivision</u>. No Lot shall be resubdivided nor shall a fractional part of any Lot be sold without the consent of the Trustees, which consent shall not be unreasonably withheld. In the event either of the foregoing is approved, then the assessment attributable to the Lot so subdivided shall be pro-rated between the resulting Lots.
- 4. <u>Commercial Use</u>. Except for the promotional activities conducted by First Party in connection with the development of the Subdivision and the marketing and sale of residences therein and the conduct of a home occupation in strict accordance with the provisions of the applicable zoning ordinances, no commercial activities of any kind shall be conducted on any Lot. Further, no residence constructed upon the Property shall be used as a rooming or boarding house or group home.
- 5. <u>Nuisances</u>. No loud, noxious or offensive activity shall be carried on upon any Lot or Common Ground in the Subdivision, nor shall anything be done thereon that may be or become a nuisance or annoyance to the neighborhood. No exterior lighting shall be directed outside the boundaries of a Lot or other parcel.
- 6. <u>Maintenance</u>. Each Owner shall maintain and keep his Lot in good order and repair, and shall do nothing which would be in violation of law. Trash, rubbish, toys, tools, cases, crates or any discarded item shall not be left in the front or back yard of any Lot overnight, and no exterior front yard appurtenances such as sculptures, bird baths or similar personal property items which are not permanently affixed to or made a part of the realty shall be placed in the front yard of any Lot.
- 7. <u>Obstructions</u>. There shall be no obstruction of any portion of the Common Property or any storage or construction or planting thereon by an Owner. No clothes, laundry or other articles or equipment shall be placed, hung, exposed or stored in any portion of the Common Property or in any portion of the exterior or yard area of any Lot or on or about the exterior of any building.
- 8. <u>Animals</u>. No animals, reptiles, birds, horses, rabbits, fowl, poultry, cattle or livestock of any kind shall be brought onto or kept on the Properties, except that no more than two dogs, cats, or other household pets (except house pets with vicious propensities) may be kept or maintained on any Lot, provided that such pets not kept for any commercial purpose and provided that such pets are at all times leashed and no "runs" or other outside structures are erected or installed therefore. The keeping of any pet which by reason of its noisiness or other factor is a nuisance (as determined by the Trustees in their sole judgment) or annoyance to the neighborhood is prohibited.
- 9. <u>Trucks, Boats, Etc.</u> No trucks (other than pick-up trucks not exceeding 3/4 ton) or commercial vehicles, boats, motorcycles, campers, house trailers, boat trailers or trailers of any

other description shall be permitted to be parked or stored on any Lot unless they are parked or stored in an enclosed garage or in such other enclosure (open or otherwise) approved by the Architectural Control Committee, except only during periods of approved construction on the Lot. Further, no motor vehicle or equipment shall be repaired or otherwise serviced in front of or adjacent to any residence in the Subdivision. Should the owner of any Lot question whether or not his/her vehicle is a "commercial vehicle", he/she shall submit a request to the Architectural Control Committee, and the Architectural Control Committee, in its sole discretion will determine if such vehicle shall be considered a "commercial vehicle" for the purposes of this Indenture. In the event this Article IX Section 9 of the Indenture is violated, the Trustees are authorized, in their sole discretion, to fine the offending Lot Owner up to \$250.00 per day that the violation continues.

- 10. <u>Abandoned Vehicles</u>. No abandoned cars, motorcycles, jeeps, trucks or motor vehicles of any kind whatsoever that are unable to move under their own power may be stored or suffered to remain upon any of the Common Property or on any Lot. If any such motor vehicle is so stored or remains on the aforesaid premises, the Trustees may take the necessary steps to remove the same at the Owner's expense.
- 11. <u>Vehicular Sight Lines</u>. No fence, wall, tree, hedge or shrub planting shall be maintained in such manner to obstruct sight lines for vehicular traffic. Except as may be required to comply with the prior sentence, no live tree shall be removed without the approval of the Architectural Control Committee.
- 12. <u>Temporary Structures</u>. No structure of a temporary character, trailer, tent, shack, garage, barn or other out building shall be used on any Lot at any time as a residence, either temporarily or permanently.
- 13. <u>Signs</u>. No signs, advertisements, billboards or advertising structures of any kind may be erected, maintained or displayed on any Lot; provided, however, that nothing herein shall prohibit signs erected or displayed by First Party in connection with the development of the Property and the marketing and sale of residences therein.
- 14. <u>Garbage</u>. No trash, garbage, rubbish, refuse, debris, trash cans or trash receptacles of any type shall be stored in the open on any Lot, but shall be kept secured within the improvements located on each Lot; provided, however, after sunrise on any day designated for trash pick-up, trash, garbage, rubbish, refuse and debris secured within appropriate trash cans or receptacles may be placed at the street curbing for pick-up; and, provided, further, that trash cans or receptacles shall be removed and secured within the improvements on each Lot prior to sundown of the same day.
- 15. <u>Utility and Drainage Easements</u>. Easements for installation and maintenance of utilities and drainage facilities are established in this Indenture and are and/or will be reserved as shown on the recorded plats of the Property. Wi thin these easements, no structure, planting or other material shall be placed or permitted to remain which may damage or interfere with the installation and maintenance of utilities, or which may change the direction or flow of drainage

channels in the easements, or which may obstruct or retard the flow of water through drainage channels in the easements

- 16. Oil Drilling. No oil drilling, oil development operations, oil refining, quarrying or mining operations of any kind shall be permitted upon or in any Lot or portion of the Property, nor shall oil wells, tanks, tunnels, mineral excavations or shafts be permitted upon or in any Lot or portion of the Property. No derrick or other structure designated for use in boring for oil or natural gas shall be erected, maintained or permitted upon any Lot or portion of the Property.
- 17. <u>Cul-De-Sac, Etc.</u> No above-ground structure, other than required street lights, may be erected upon a cul-de-sac, divided street entry island, or median strip, without the written approval of the City of O'Fallon, Missouri.
- 18. <u>Fences.</u> No fencing or screening of any kind shall be erected or maintained on any Lot without the prior written consent of the Architectural Control Committee and unless in strict compliance with the following standards and requirements, to-wit:
- (a) Other than as expressly permitted or limited by the provisions of this Section 18, the maximum height for full perimeter fencing shall be forty-eight inches (48").
- (b) Fencing shall only enclose the rear yards of any Lot. Chain link fencing will not be allowed in any circumstance. Rear yard fencing shall be full perimeter, and no fencing shall be erected or maintained on any Lot between the rear comer of the residence constructed upon such Lot and the street upon which such Lot fronts. Except under extraordinary circumstances (as defined below) fencing must start at the rear comers of the residence and must be within four inches (4") of the lot lines and lot corners. With respect to comer lots, fencing along the side of the rear yard facing the street shall not be placed any nearer to said street than four inches (4") of the building line limit established by the subdivision plat. As used in this paragraph, the term "extraordinary circumstances" shall include the necessity to protect "green space," avoiding the destruction of a tree canopy, a severe or extreme rear yard slope, or, in certain instances determined by the Architectural Control Committee, the interference by utility structures. When an extraordinary circumstance exists, with prior written consent of the Architectural Control Committee, fencing may be set beyond four inches (4") of the lot lines and lot comers; provided, however, prior to providing its consent, the Architectural Control Committee may, in its discretion, require the written approval of all adjoining Lot Owners for the fence variance. In those instances where written consent is given, the Lot Owner shall continue to maintain that portion of such Owner's Lot that is located outside the fence, and the Owner's failure to do so on more than three (3) occasions as determined by the Trustees serving notice of such failure on the Owner shall be considered revocation of the variance and the fence shall be considered in violation of the Indenture and, upon notice by the Trustees, shall be removed or brought into strict compliance within sixty (60) days.
- (c) Except as may otherwise be approved by the Architectural Control Committee with respect to Lots backing to the Golf Course Property, all fencing, with the exception of the Wrought iron pool fencing and patio privacy fencing, both described later herein, shall be one of

the four (4) approved styles appearing in <u>Exhibit C</u> attached to and made a part hereof and of the <u>Indenture</u> by reference.

- (d) All perimeter fencing on Lots backing to the Golf Course Property shall be attached to and the same elevation/height as the fencing installed by First Party or the owner/operator of the Golf Course, and each Owner shall be responsible for any damage done to the Golf Course fencing in attaching thereto.
- (e) All perimeter fencing whether on Lots backing to the Golf Course Property or otherwise shall be made of white vinyl, and the Architectural Control Committee may require that the actual material being considered be provided to them for approval.
- (f) Fencing may be any picket width up to a maximum of six inches (6"), and, regardless of picket width, the minimum open space between pickets shall be three inches (3").
 - (g) All picket fences shall be installed with the good siding facing out.
- (h) All fence posts shall be anchored in a base of concrete at least one (1') foot six (6") inches deep into the soil.
- (i) Swimming pool fencing shall only be of wrought iron and of the style appearing in Exhibit C attached to and incorporated herein by reference. Under no circumstances may swimming pool fencing exceed a height of forty-eight inches (48"). Swimming pool fencing may be erected either around the perimeter of the concrete or wood swimming pool apron or as a full perimeter fence.
- (j) Six foot (6') privacy or "shadow box" fences shall only be allowed around attached patios and decks on the Lots and may be constructed on the Common Ground by the Trustees.
- (k) Notwithstanding any provision hereof to the contrary. With the prior written consent of the Architectural Control Committee, a six foot (6') privacy fence may be placed along the border of a busy street or to screen an adjacent parcel of property not within the Subdivision. In such event, the fencing on all Lots bordering such area shall be of the same style, material and configuration.
- (l) Within one (1) year following the erection of a fence, the Trustees may, in their sole discretion, require the Lot Owner to landscape along such fence, in which event landscaping may include vegetation such as rambling rose, multi-flora rose, evergreen shrubbery or such similar materials as may be approved by the Trustees.
- 19. <u>Television Antennae</u>. No exterior television or radio antennae, towers or similar structures will be allowed on any Lot in the Property. Further, except as may be approved by the Architectural Control Committee pursuant to Article VI of this Indenture, no Lot shall have an exterior freestanding signal receiving dish or similar appliance; provided, however, notwithstanding anything contained herein to the contrary, the Architectural Control Committee

may not approve installation of a satellite or digital dish receiver which is more than eighteen inches (18") tall and wide.

- 20. <u>Hazardous and/or Unsightly Materials</u>. No above-ground gas, propane or gasoline, oil or other hazardous material storage tanks or devices shall be permitted upon or in any Lot or the Common Ground of the Subdivision.
- 21. <u>Swimming Pools.</u> (a) No above ground swimming pools will be allowed on any Lot in the Subdivision unless they are recessed at least one-half (1/2) of their exterior depth into the yard or the slope of a yard and completely surrounded by decking, properly skirted to the surrounding ground level so as to present the appearance of an in-ground pool. The plans for any such pool must be submitted to and approved by the Architectural Control Committee, and shall include drawings, material lists, landscape detail and any other information deemed necessary by the Architectural Control Committee in its sole discretion. The approval of any such pool shall not constitute a precedence for other such structures, and each instance will be determined on a case by case basis.
- (b) All in-ground pools must have at least four feet (4') of concrete or some other such decking material surrounding the entire pool.

Any requirements set forth in this Section for approval of installation of pools that may conflict with any governmental codes or guidelines may be changed by the Trustees to conform with such governmental guidelines.

ARTICLE X GOLF COURSE PROPERTY

In addition to the rights and easements granted elsewhere in this Indenture and on the plat(s) of the Subdivision, First Party hereby grants and establishes the following easements for the benefit of the owner(s), operators and users of the Golf Course Property:

1. <u>Bad Shot Easement.</u> A non-exclusive perpetual easement, license, right and privilege for golf balls which unintentionally go upon the Property (hereinafter referred to as the "Bad Shot Easement"), but in no event shall this Bad Shot Easement permit any person to go upon the Property to retrieve such golf balls or to strike a golf ball with a golf club or other instrument from within the boundaries of the Property. By purchasing a Lot adjacent to the Golf Course Property, the Owner thereof acknowledges that such location may result in nuisances and hazards to persons and property on such Lot as a result of golf course operations and each Owner, by acceptance of a deed, covenants for itself and its successors and assigns that it shall assume all risks associated with such location, including but not limited to, the risk of property damage (including without limitation, broken windows) or personal injury arising from stray golf balls or actions incidental to the golf course operations and shall indemnify and hold First Party, the Trustees and the owner(s) and/or operator(s) of the Golf Course Property and their respective subsidiaries, affiliates, offices, directors, heirs, successors and assigns, harmless from any liability, claims or expenses, including reasonable attorney's fees, arising from such property

damage or personal injury. Nothing herein contained, however, shall be deemed to release individual golfers from their negligence or willful misconduct.

- 2. <u>Sign Easement</u>. A non-exclusive, perpetual easement, license, right and privilege to, in cooperation with First Party, install and maintain a sign or signs identifying the entrance of the Subdivision as also the entrance to the golf course (hereinafter referred to as the "Sign Easement"); provided, however, once approved by First Party, any such sign or signs shall not be changed or altered other than routine maintenance without the consent of the Architectural Control Committee.
- 3. <u>Drainage Easement</u>. A non-exclusive, perpetual easement, license, right and privilege to, in cooperation with First Party and consistent with the drainage and development plans for the Subdivision, drain storm water from the Golf Course Property to any detention basins maintained on the Property and designated to receive such discharge (hereinafter referred to as the "Drainage Easement").

ARTICLE XI GENERAL PROVISIONS

These general provisions shall apply to the foregoing Indenture:

- 1. <u>Enforcement</u>. Enforcement of any of these covenants shall be by proceedings at law or in equity against any person or persons violating or attempting to violate any such covenants and may be brought to restrain any such violation and/or to recover damages therefore together with reasonable attorney's fees and court costs.
- 2. <u>Actions by Trustees</u>. The Trustees are authorized to act through a representative, provided, however, that all acts of the Trustees shall be agreed upon by at least a majority of said Trustees. No Trustee shall be held personally responsible for his wrongful acts, and no Trustees shall be held responsible for the wrongful acts of others. No Trustee shall be held personally liable for injury or damage to persons or property by reason of any act or failure to act of the Trustees, collectively or individually. The Trustees from time to time serving hereunder, except Trustees appointed pursuant to Article IV, Section 4 hereof, shall not be entitled to any compensation or fee for services performed pursuant to this Indenture.
- 3. <u>Adjoining Tracts</u>. The Trustees named hereunder shall be the Trustees of the Property and are authorized and empowered to cooperate and contract with Trustees of adjoining or nearby tracts in the development and maintenance of facilities inuring to the benefit and general welfare of the inhabitants of the entire area.
- 4. <u>Additions to Property</u>. In its sole discretion, First Party may but shall not be obligated to from time to time and at any time add to the Property all or any part of the real property (sometimes hereinafter referred to as the "Additional Property"), so long as that part of the Additional Property so added will be used for single or multi-family residential purposes and/or Common Ground. Any additions authorized under this Section shall be made by executing and delivering to the Trustees and filing of record in the St. Charles County Records

an instrument(s) executed by First Party which shall extend this Indenture to the portion of the Additional Property to be added, which instrument(s) may contain such complementary additions and modifications of the covenants and restrictions contained in this Indenture as First Party may deem necessary or desirable in its sole and absolute discretion to reflect the different character, if any, of the Additional Property. Whether added to the Subdivision or not, First Party hereby grants and establishes a Sign Easement and Drainage Easement (both as defined in Article X of this Indenture) in favor of the Additional Property.

- 5. Amendments. The provisions hereof may be amended, modified or changed from time to time prior to completion of the development by First Party by recording an instrument of amendment in the Office of the Recorder of Deeds for St. Charles County, Missouri. Thereafter, the provisions hereof may be amended, modified or changed by the written consent of two-thirds (2/3rds) of all the Owners, with any such amendment, modification or change being recorded in the Office of the Recorder of Deeds for St. Charles County, Missouri. No amendment, modification or change shall reduce or modify the obligations or rights granted to or imposed upon the Trustees or eliminate the requirement that there be Trustees unless some person or entity is substituted for the Trustees with their responsibilities and duties in a manner approved by the City of O'Fallon.
- 6. <u>Severability, Etc.</u> All covenants and agreements herein are expressly declared to be independent and not interdependent. No laches, waiver, estoppel, condemnation or failure of title as to any part of the Property or any Lot in the Property shall be of any effect to modify, invalidate or annul any grant, covenant or agreement herein with respect to the remainder of the Property, saving always the right to amendment, modification or repeal as hereinabove expressly provided.
- 7. <u>Invalidation</u>. Invalidation of anyone of the covenants of this Indenture shall in no way affect any other provision hereof.
- 8. <u>Assignment of First Party</u>. The rights, powers and obligations granted to the First Party may be assigned or transferred by the First Party, in whole or in part, to any other person or entity or persons or entities to whom First Party sells, transfers, or assigns all or any of the Lots in the Subdivision.
- 9. Rights During Construction and Sale. Notwithstanding any provision contained in this Indenture to the contrary, until all Lots authorized by the Ordinance to be developed in the Property have been sold and conveyed for residential use, First Party and its successors and assigns shall have the right and privilege (i) to erect and maintain advertising signs, sales flags and other sales devices and banners for the purpose of aiding the sale of Lots and residences in the Property, and (ii) to maintain sales, business and construction offices in display homes or trailers on the Property (including without limitation, the Common Ground) to facilitate the completion of development of the Subdivision and construction and sale of residences and improvements on the Property. First Party's construction activities shall not be considered a nuisance, and First Party hereby reserves the right and privilege for itself and its successors and assigns to conduct the activities enumerated in this Section until all Lots in the Property have

been sold and conveyed for residential purposes. The provisions of this, Article XI, Section 9, shall not be amended, modified or deleted without the prior written consent of First Party.

- 10. Term. Except where permanent easements or other permanent rights or interests are herein created, the covenants and restrictions of this Indenture shall run with and bind the Property for a term which is the longer of: (i) thirty (30) years from the date of recordation of this Indenture, after which said covenants and restrictions shall be automatically extended for successive periods of ten (10) years each, unless an instrument signed by the then Owners of two-thirds (2/3) of the Lots subject hereto has been recorded agreeing to terminate this Indenture as of the end of any such ten (10) year period, but in no event prior to the vacation of the plat(s) of the Subdivision by the City of O'Fallon, Missouri, or its successors; or (ii) as to any subdivision of the property, for the duration of the subdivision encumbered hereby unless continued in effect by the vote of two-thirds (2/3) of the Lots in such subdivision by an appropriate instrument filed of record prior to the vacation of the plats of such subdivision as aforesaid. No such agreement of termination shall be effective unless made and recorded one (1) year in advance of the effective date of such termination, and unless written notice of the proposed agreement of termination is sent to every Owner at least ninety (90) days in advance of any action taken.
- 11. <u>Conflict</u>. In the event of any conflict between this Restatement and the Indenture, this Restatement shall control.

IN TESTIMONY WHEREO)F , the said Trus	stees have hereunto	executed this Inde	nture
the day and year first above written.				
	-			
	_			

STATE OF MISSOURI)	
)SS. COUNTY OF ST. CHARLES)	
On this day of, to me personally known, he/she is a Trustee of Turtle Creek Neighborhood foregoing instrument as his/her free act and deed IN TESTIMONY WHEREOF, I have her in the County and State aforesaid, the day and ye	who, being by me duly sworn, did say that d Association and that he/she signed the in such capacity. reunto set my hand and affixed my official seal
My term expires:	Notary Public
STATE OF MISSOURI))SS. COUNTY OF ST. CHARLES)	
On this day of, to me personally known, who, being by me duly Creek Neighborhood Association and that he/she act and deed in such capacity. IN TESTIMONY WHEREOF, I have her in the County and State aforesaid, the day and ye	sworn, did say that he/she is a Trustee of Turtle e signed the foregoing instrument as his/her free reunto set my hand and affixed my official seal
My term expires:	Notary Public

STATE OF MISSOURI	
)SS.
COUNTY OF ST. CHARLES)
On this day of	, 2013, before me appeared,
to me personally known, who,	being by me duly sworn, did say that he/she is a Trustee of Turtle
Creek Neighborhood Associati	on and that he/she signed the foregoing instrument as his/her free
act and deed in such capacity.	
IN TESTIMONY WHE	EREOF, I have hereunto set my hand and affixed my official seal
in the County and State aforesa	aid, the day and year first above written.
	Notary Public
My term expires:	


EXHIBIT "A" LEGAL DESCRIPTION

EXHIBIT "B" GOLF COURSE PROPERTY

EXHIBIT "C" APPROVED FENCING

BUFFTECH WHITE VINYL TCACC APPROVED STYLES

Contemposition



meet the needs of today's demanding lifestyles.

A durable maintenance-free fence adds value and aesthetic appeal to any property.

Monarch

Heights: 3' & 4'. Colors: white


Princeton

Heights: 3', Colors: white 5' & 6' heights include mid-rail (see inset).


Heights: 3', 3-1/2', 4', 5' & 6'. Colors: white, tan & grey. 5' & 6' heights include mid-rail (see inset).

21.21.22 AT







Baron Heights: 3' & 4'. Colors: white




Colonial





Yorkshire





TURTLE CREEK
APPROVED WHITE
VINYL FENCE STYES

EXHIBIT "D" LEASED PROPERTY

All of Turtle Creek Plat Five as recorded in Plat Book 35 Page 140 of the St. Charles County Records Office.